

Project Concept Report

This is a conceptual report. The project features and layouts will be further refined through planning and design phases.

Project: Dijon Ave Phase II (Midway -Bluebonnet Boulevard)

Date: November 12, 2019



CONCEPT REPORT



Image above represents broad outline of the project area as shown in 2018 MOVEBR tax plan proposition

PROJECT: Dijon Ave Phase II (Midway - Bluebonnet Boulevard)

MOVEBR Program ID: 25 Project Length (miles): 0.6 Estimated Cost: \$8,000,000 Funded from Proposition: \$8,000,000

PROJECT OVERVIEW

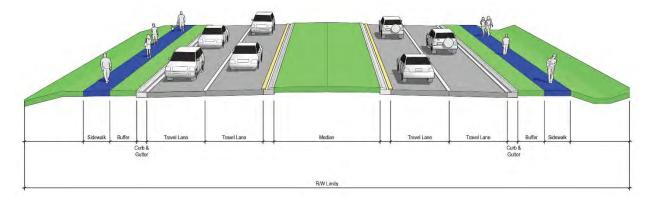
The proposition scope of work includes four-lane boulevard with curb and gutter. Dijon Avenue Phase II is a new roadway, beginning at the end of Dijon Phase I and intersecting with Bluebonnet Boulevard at a signalized intersection. The MOVEBR Midway Project No. 28 intersects Dijon Avenue Phase II. The proposed roadway is a four-lane boulevard section with a median and sidewalks on both sides.





TYPICAL SECTION

The graphic below provides a conceptual view of the potential proposed improvements that will be considered for the project.



PROJECT STATUS

This project is currently in the right-of-way acquisition phase.

COMPLETE STREETS

The MOVEBR Program has developed design guidelines that aim to institutionalize the Complete Streets policy by accommodating people walking, biking or accessing transit, regardless of age and ability. Examples of complete streets policy elements are on-street bike lanes, wide shoulders, one-way cycle tracks, sidewalks, shared use paths, bus stop platforms, and crosswalks.

DRAINAGE AND GREEN INFRASTRUCTURE CONSIDERATIONS

Fill mitigation, which serves to maintain overall floodplain storage, will occur on this project. Stormwater detention areas tying to the drainage system are being developed in conjunction with each new MOVEBR project.

Among the drainage considerations for this specific project are the following:

A portion or all of this project is located a Special Flood Hazard Area (SFHA).

This project location was in an area identified as an "estimated inundation area" from the 2016 floods. This map can be viewed at





https://www.arcgis.com/home/webmap/viewer.html?webmap=cb332217bdab 4572b4930e02d6655f84

Existing drainage for the project area utilizes an open (ditch) system, and the proposed drainage system will continue to do so.

Each project budget includes funding for green infrastructure to improve water quality and mitigate impacts of stormwater runoff. Examples of green infrastructure include but are not limited to porous pavement, creation or maintenance of a tree canopy, bioswales, planter boxes, rain gardens, and land conservation efforts.

ENVIRONMENTAL CONSIDERATIONS

Initial reviews support the following:

No environmental considerations are known at this time.

*Note that this is not exhaustive of possible future environmental considerations.

TRAFFIC & SIGNALIZATION INTERSECTIONS

The Projected Average Daily Traffic (ADT) for year 2042 is 12,000 vehicles per day.

The current concept supports turn lanes at major intersections for budget purposes. Future traffic studies will identify locations for turn lanes, median openings and connections (driveways, side streets etc.).

Signal systems will be upgraded as a part of future projects if required due to future configurations.





UTILITIES CONSIDERATIONS

A preliminary assessment of the project area provides for the utilities listed below. Potential utility relocation costs will be included in the project budget if the infrastructure is located within the utility's own servitude.

Possible Utilities	Existing	Adjust/Relocate
Underground Electric	No	No
Overhead Electric	Yes	No
Overhead Electric Transmission	Yes	No
Water	Yes	No
Sanitary Sewer	No	No
Communication	Yes	No
CATV	Yes	No
Gas Distribution	No	No
Pipeline	No	No

RIGHT OF WAY CONSIDERATIONS

Minimal residential or commercial right of way acquisitions are anticipated at this time.

PROJECT CONCEPT PLANS

The following pages provide a potential solution for the proposed project. The initial project features and layouts, shown within the concept plans, will be further refined through planning and design phases of the project.



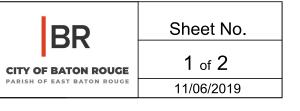


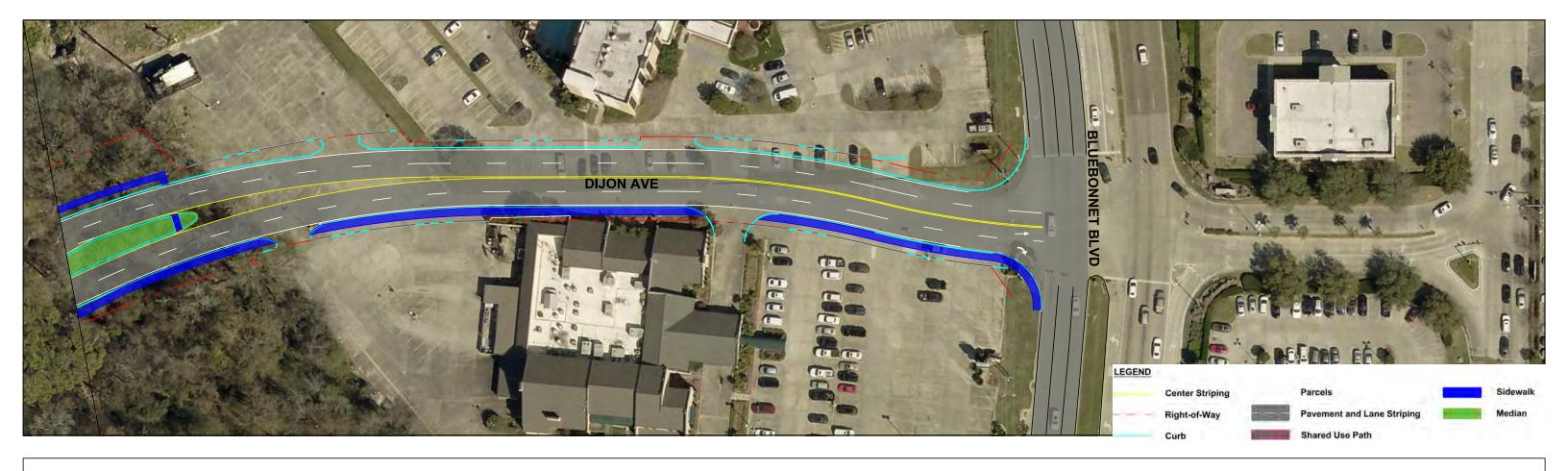
DIJON AVE

DIJON AVE PHASE II (MIDWAY TO BLUEBONNET)











DIJON AVE PHASE II (MIDWAY TO BLUEBONNET)

BR	Sheet No.
CITY OF BATON ROUGE	2 of 2
PARISH OF EAST BATON ROUGE	11/06/2019