





Image above represents broad outline of the project area as shown in 2018 MOVEBR tax plan proposition

### Project: Groom Rd. (LA 19 to Plank Rd.)

MOVEBR Program ID: CEP-51 Project Length (feet): 13,800

Estimated Cost: \$25,000,000 Funded from Proposition: \$25,000,000

#### **PROJECT OVERVIEW**

This project is proposed to enhance pedestrian and potentially bicycle mobility for users traveling to the schools and other public facilities along the corridor. Reconfiguring excessively wide travel lanes is one of the main considerations to provide a multi-modal Complete Streets concept. Drainage will be analyzed and improved along the corridor to alleviate known occurrences of flooding in localized areas. High visibility crosswalks at all intersections and pedestrian countdown signals at signalized intersections will also be considered. This project will be coordinated with the MOVEBR New Capacity Improvements project along McHugh Rd, from Groom Rd. to Lower Zachary.

Current Condition: Two-lane undivided w/sidewalks

Proposed Condition: See Typical Sections for Preliminary Concept Alternate(s).

During later phases, other alternate improvements will be

developed and finalized with input from the public.





#### **PROJECT STATUS**

This project is currently in the planning phase.

### **COMPLETE STREETS**

The MOVEBR Program has developed design guidelines that aim to institutionalize the Complete Streets policy by accommodating pedestrians, bicyclists, and transit users, regardless of age and ability.

### DRAINAGE AND GREEN INFRASTRUCTURE CONSIDERATIONS

Among the drainage considerations for this specific project are the following:

A portion or all of this project is located within Flood Zone AE, which is considered a Special Flood Hazard Area (SFHA).

This project location was in an area identified as an "estimated inundation area" from the 2016 floods. This map can be viewed at <a href="https://www.arcgis.com/home/webmap/viewer.html?webmap=cb332217bdab4572b4930e02d">https://www.arcgis.com/home/webmap/viewer.html?webmap=cb332217bdab4572b4930e02d</a> 6655f84

Existing drainage for this project area utilizes a closed (sub-surfaced) system.

The project budget will consider funding for green infrastructure to improve water quality and mitigate impacts of stormwater runoff. Examples of green infrastructure include but are not limited to porous pavement, creation or maintenance of a tree canopy, bioswales, planter boxes, rain gardens, and land conservation efforts.

### **ENVIRONMENTAL CONSIDERATIONS**

Initial reviews support the following;

Minimal environmental considerations have been identified (potential Cultural Resources) and must be reviewed and potentially addressed.

\*Note that this is not exhaustive of possible future environmental considerations.



### **TRAFFIC & SIGNALIZATION INTERSECTIONS**

The Projected Average Daily Traffic (ADT) for year 2042 is 7,500.

The current concept supports turn lanes at major intersections for budget purposes. Future traffic studies will identify locations for turn lanes, median openings and connections (driveways, side streets etc.).

Signal systems will be upgraded as a part of future projects if required due to future configurations.

### **UTILITIES CONSIDERATIONS**

A preliminary assessment of the project area provides for the utilities listed below. Potential utility relocation costs will be included in the project budget if the infrastructure is located within the utility's own servitude.

Possible Utilities	Existing	Adjust/Relocate
Overhead Electric	•	TBD
Underground Electric	•	TBD
Water	•	TBD
Sanitary Sewer	•	TBD
Telephone	•	TBD
CATV/Fiber	•	TBD
Gas Distribution	•	TBD
Gas HP Pipeline	•	TBD

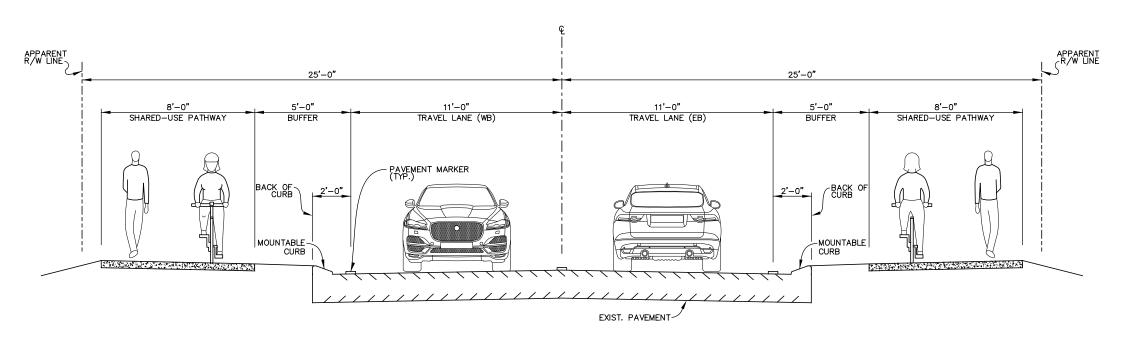
### **RIGHT OF WAY CONSIDERATIONS**

Minimal residential or commercial right of way acquisitions are anticipated at this time.

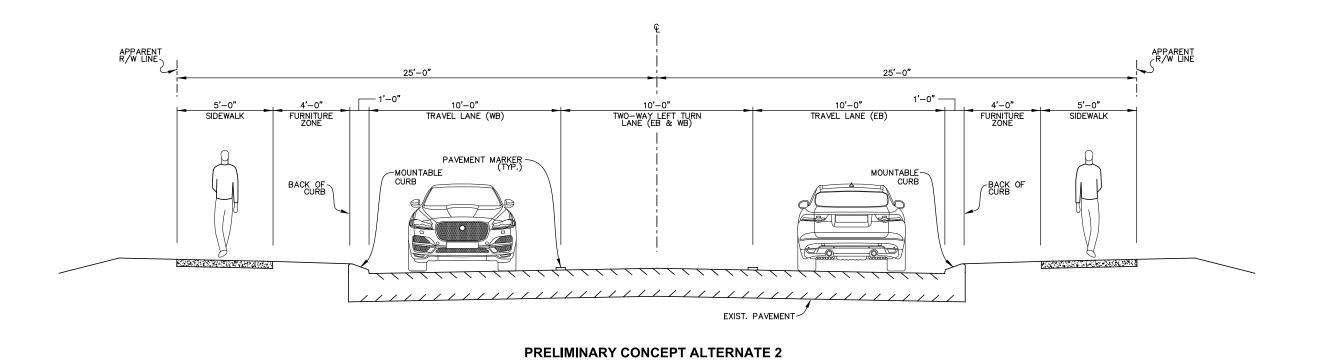


### **PROJECT CONCEPT PLANS**

The following pages provide a potential solution(s) for the proposed project. The project features and layouts, shown within the typical section(s) and concept plans, will be further refined through planning and design phases of the project.



### PRELIMINARY CONCEPT ALTERNATE 1



SCALE: 1"=5'

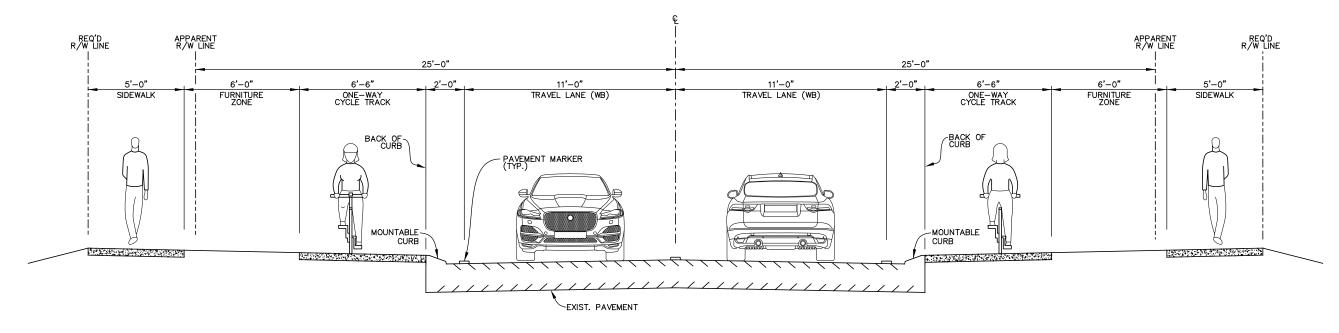


GROOM ROAD
TYPICAL SECTIONS



Sheet No.

1 of 2



### PRELIMINARY CONCEPT ALTERNATE 3

SCALE: 1"=5"

NOTE: OTHER ALTERNATE IMPROVEMENTS WILL BE DEVELOPED AND FINALIZED IN LATER PHASES. THESE COULD INCLUDE OTHER COMPLETE STREETS, GREEN INFRASTRUCTURE, AND LIGHTING APPLICATIONS



GROOM ROAD
TYPICAL SECTIONS



Sheet No.

2 of 2









Sheet No.

1 of 11







Sheet No.

2 of 11







Sheet No.

3 of 11

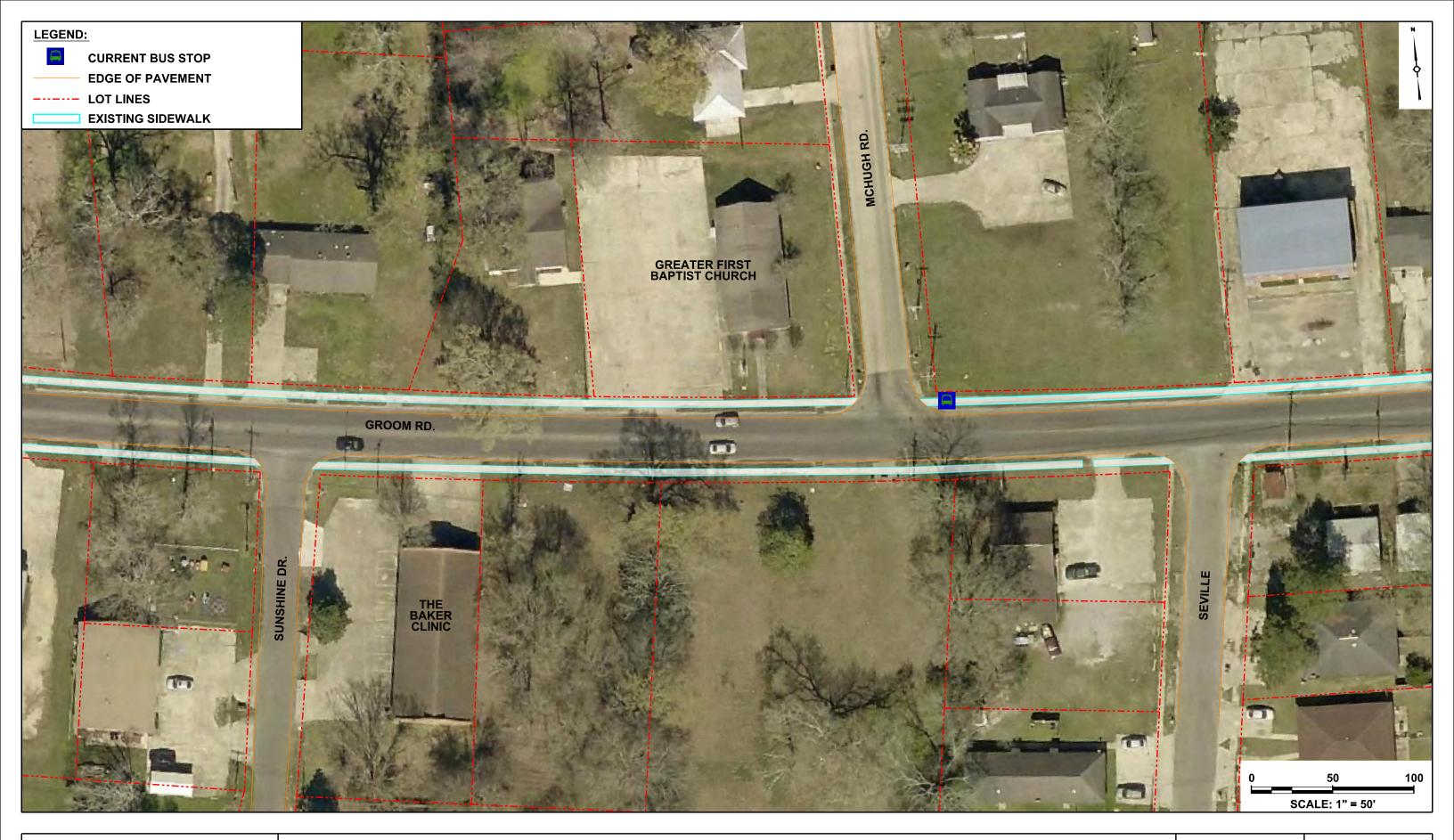






Sheet No.

4 of 11







Sheet No.

5 of 11







Sheet No.

6 of 11

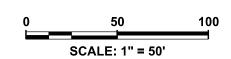
LEGEND:

CURRENT BUS STOP
EDGE OF PAVEMENT

---- LOT LINES

EXISTING SIDEWALK





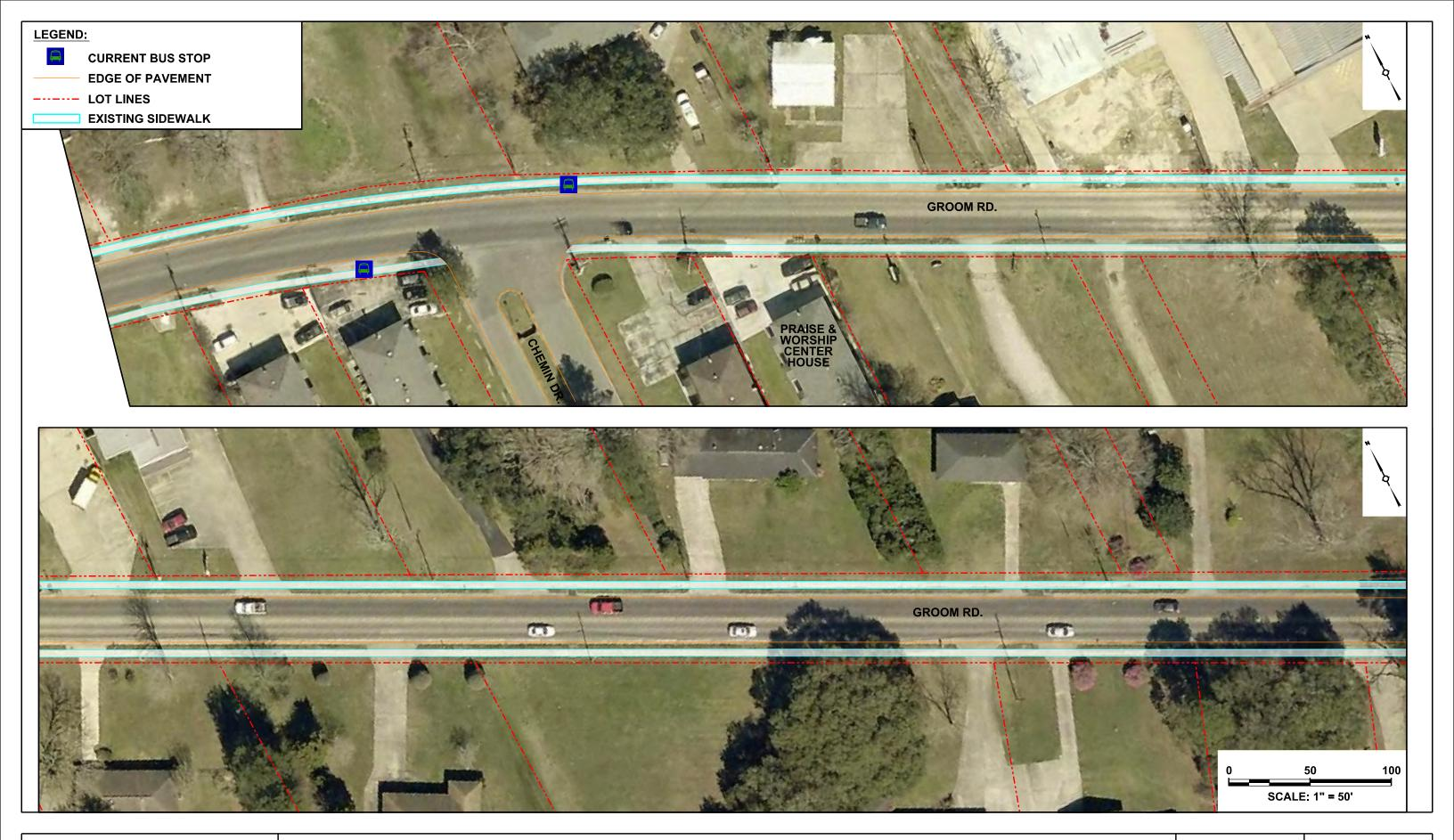


GROOM RD. (LA 19 TO PLANK RD.)



Sheet No.

7 of 11

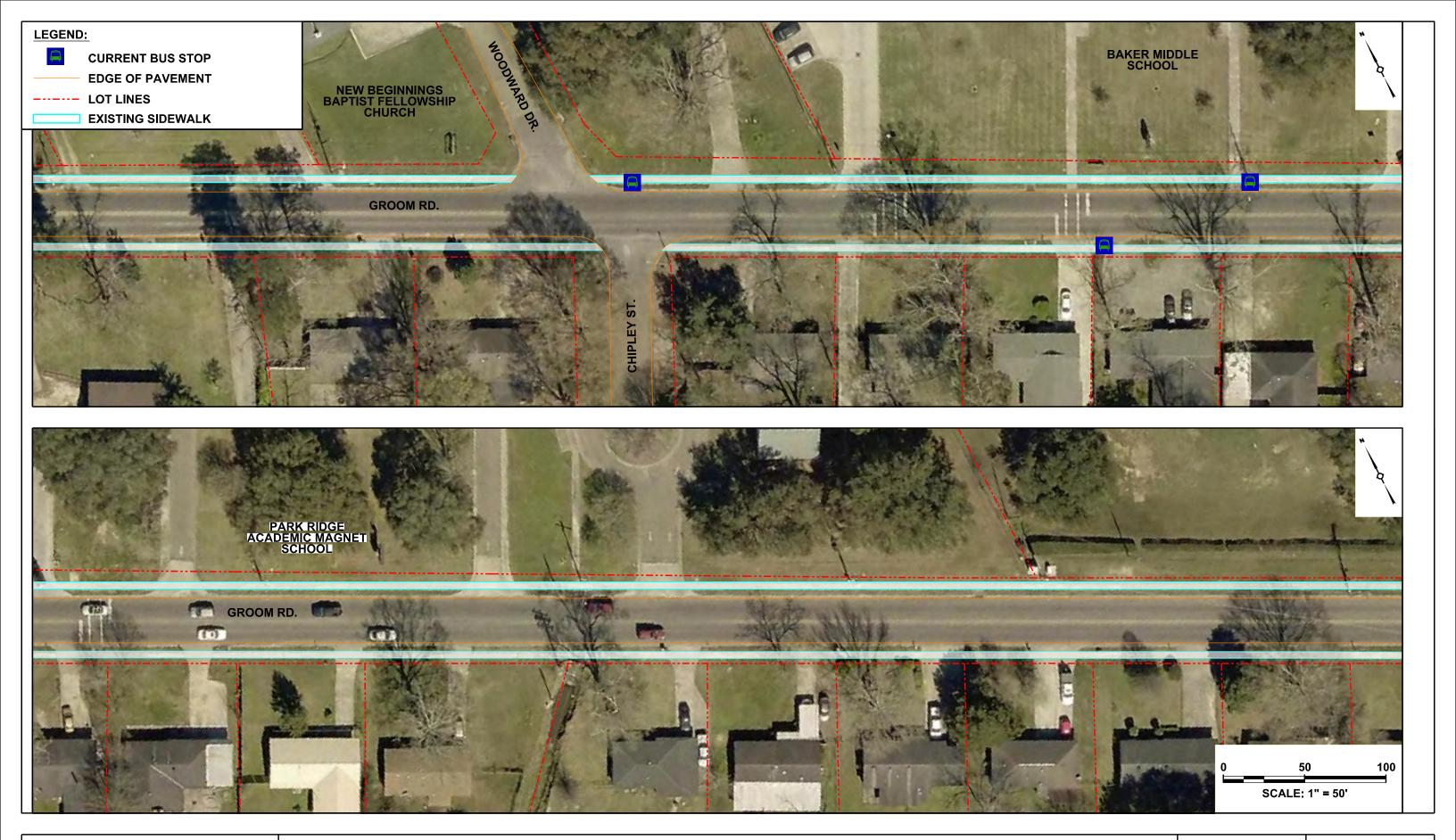






Sheet No.

8 of 11

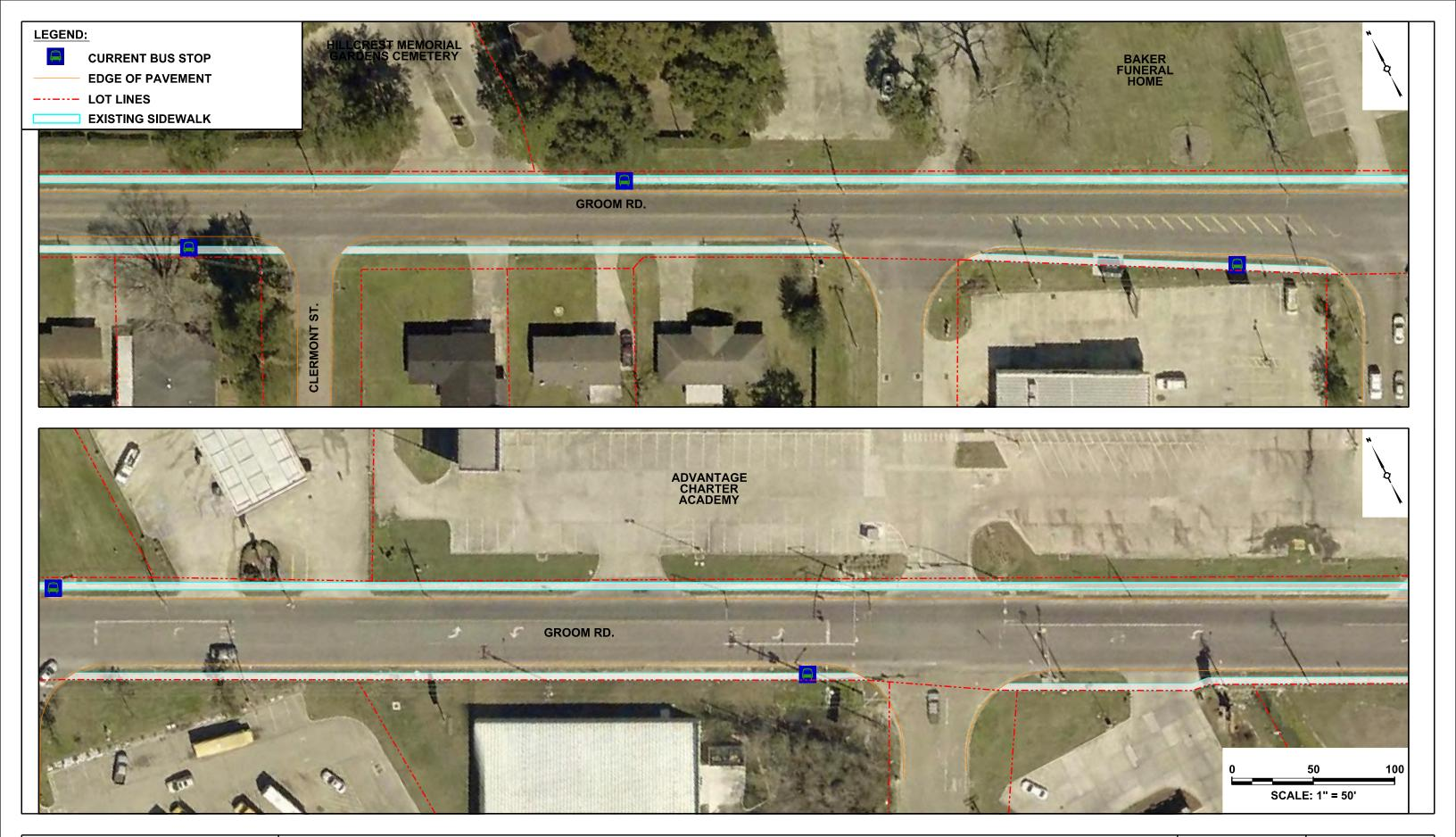






Sheet No.

9 of 11

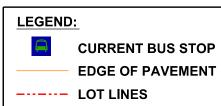




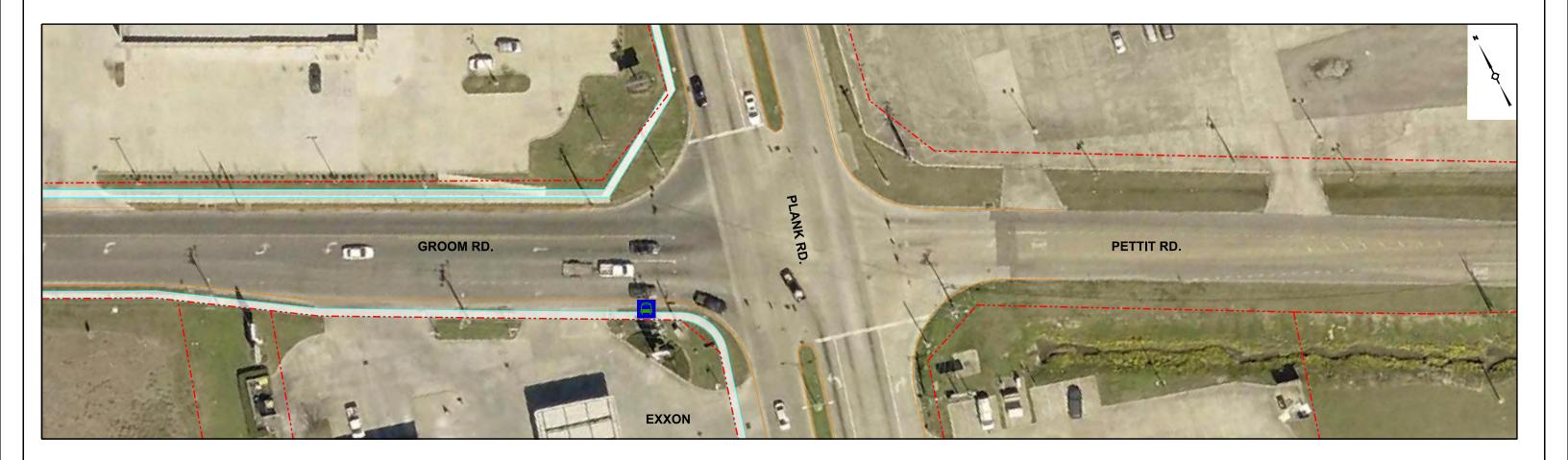


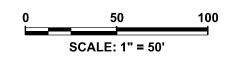
Sheet No.

10 of 11



**EXISTING SIDEWALK** 







GROOM RD. (LA 19 TO PLANK RD.)



Sheet No.

11 of 11 11/21/19